# Appendix G Service Contours Relative to Wireless Microphone Field Test Sites

This Appendix provides service contour plots for those broadcast stations within a 100-km radius relative to field test sites 11 and 12 that are assigned to channels 21-51. In each of the plots, the red push pin figure signifies the test site.

# G.1 Service Contours Relative To Test Site 11 – FedEx Field, Washington, DC

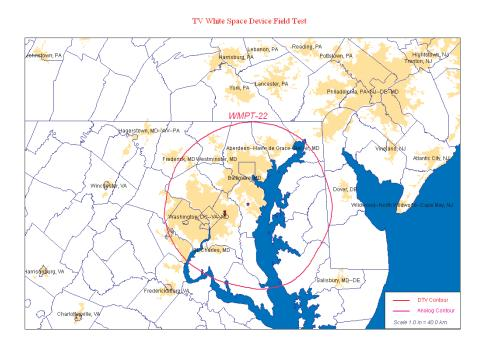


Figure G-1. Channel 22: WMPT

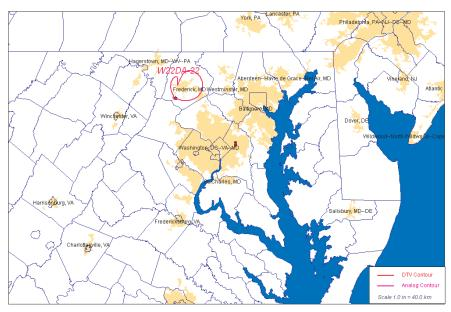


Figure G-2. Channel 22: W22DA

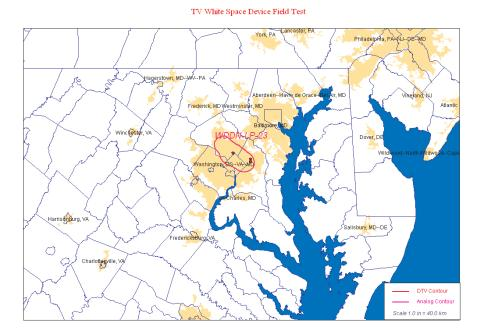


Figure G-3. Channel 23: WDDN-LP

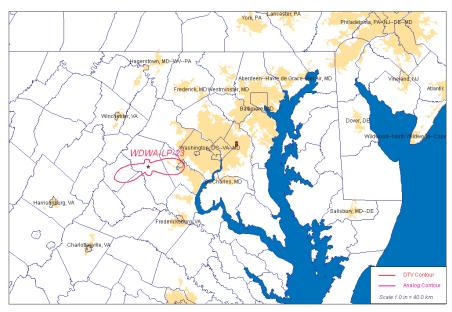


Figure G-4. Channel 23: WDWA-LP

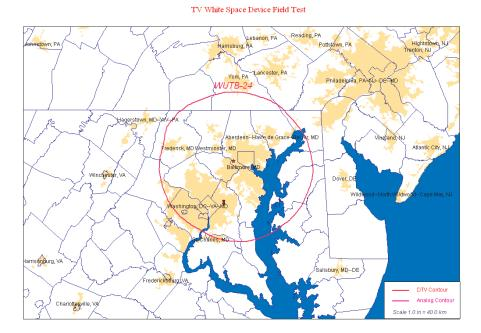


Figure G-5. Channel 24: WUTB

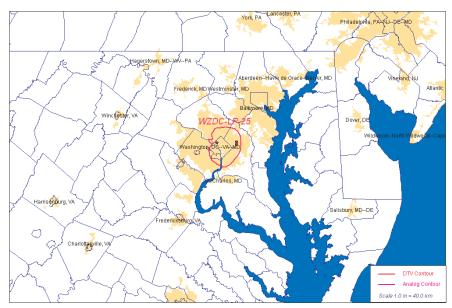


Figure G-6. Channel 25: WZDC-LP

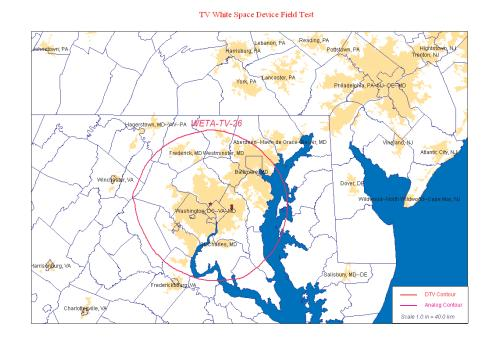


Figure G-7. Channel 26: WETA-TV

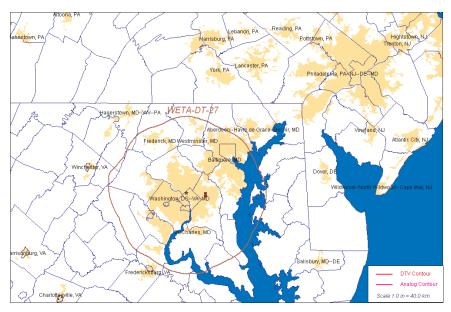


Figure G-8. Channel 27: WETA-DT

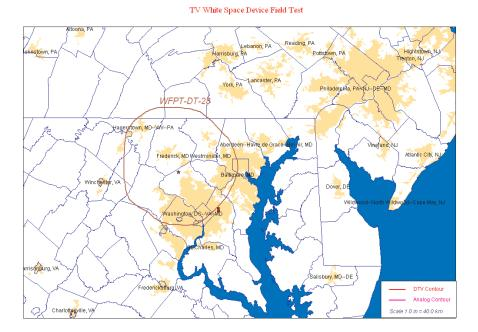


Figure G-9. Channel 28: WFPT-DT

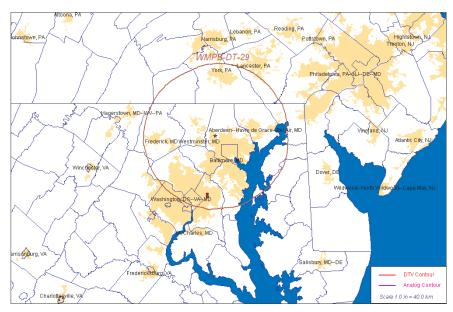


Figure G-10. Channel 29: WMPB-DT

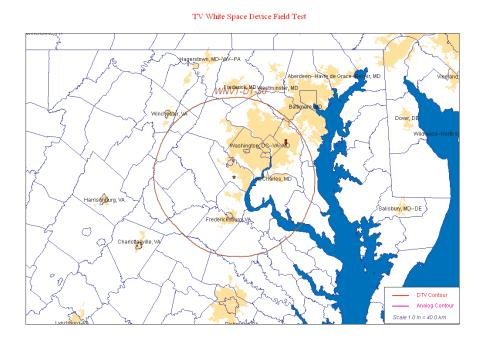


Figure G-11. Channel 30: WNVT-DT

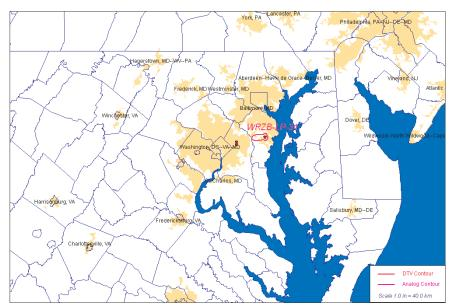


Figure G-12. Channel 31: WRZB-LP

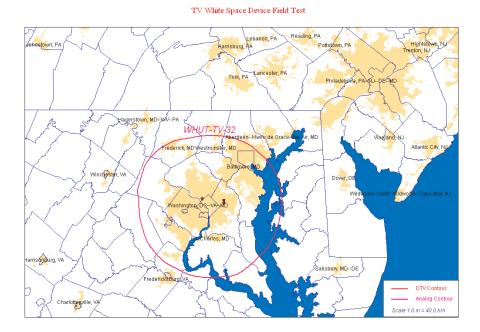


Figure G-13. Channel 32: WHUT-TV

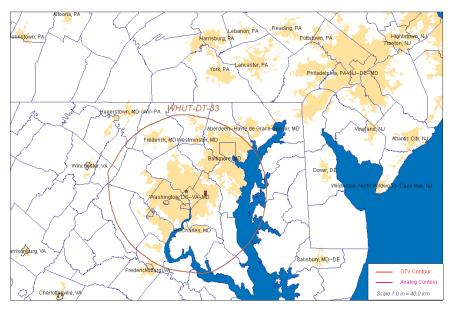


Figure G-14. Channel 33: WHUT-DT

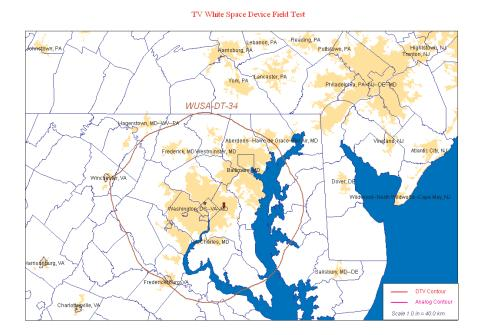


Figure G-15. Channel 34: WUSA-DT

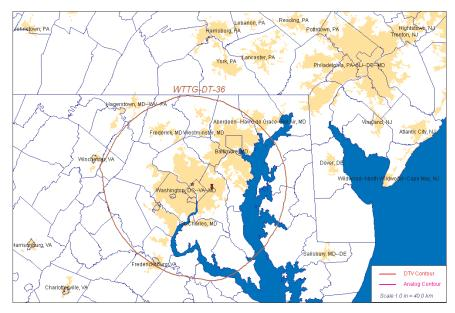


Figure G-16. Channel 36: WTTG-DT

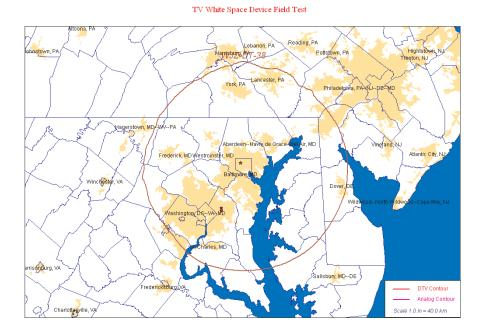


Figure G-17. Channel 38: WJZ-DT

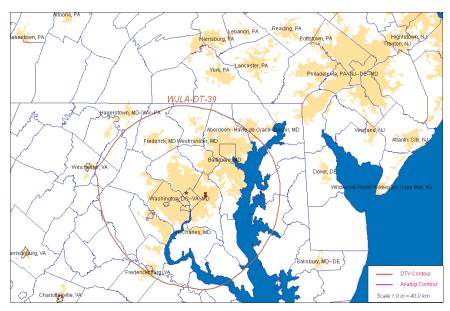


Figure G-18. Channel 39: WJLA-DT

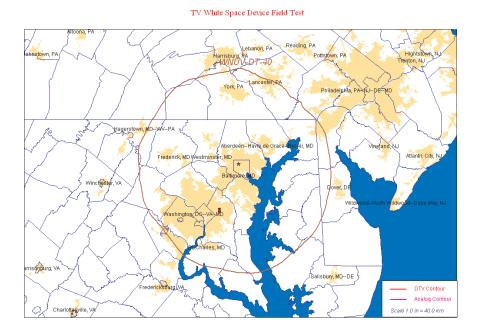


Figure G-19. Channel 40: WNUV-DT

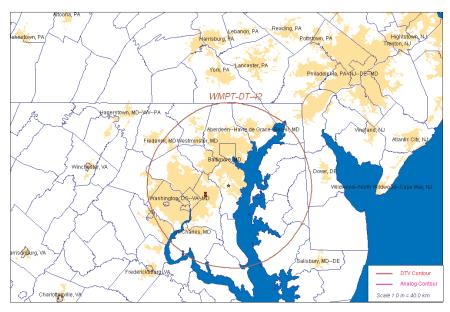


Figure G-20. Channel 42: WMPT-DT

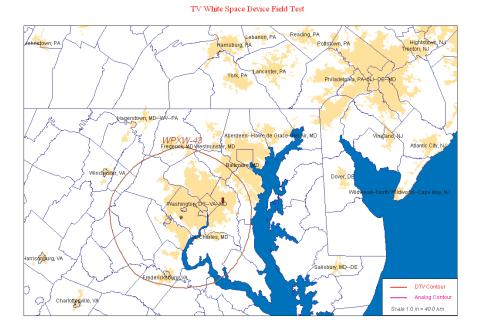


Figure G-21. Channel 43: WPXW

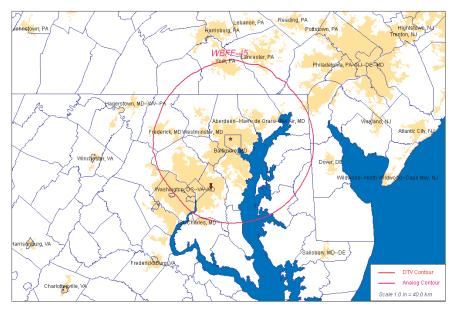


Figure G-22. Channel 45: WBFF



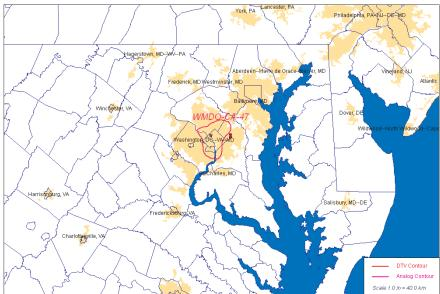


Figure G-23. Channel 47: WMDO-CA

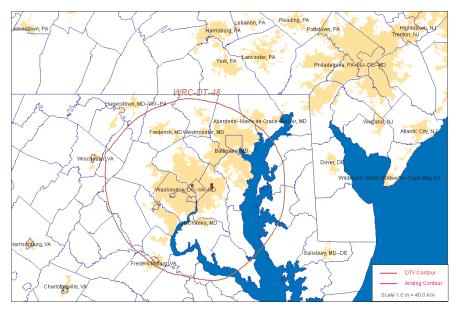


Figure G-24. Channel 48: WRC-DT

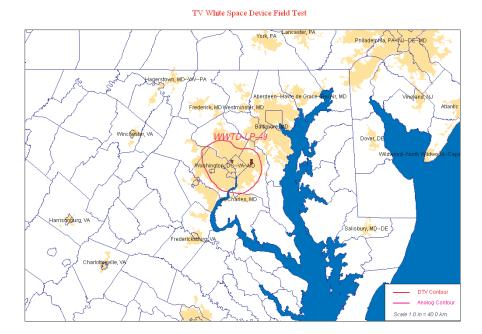


Figure G-25. Channel 49: WWTD-LP

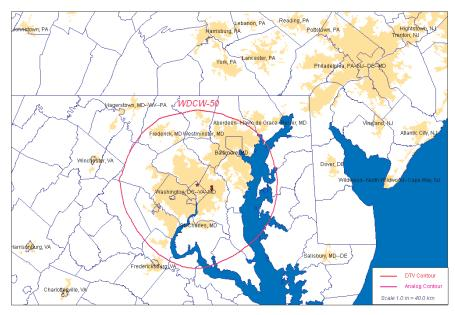


Figure G-26. Channel 50: WDCW

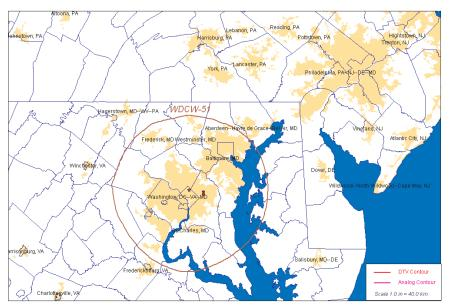


Figure G-27. Channel 51: WDCW

G.2 Service Contours Relative To Test Site 12 – Majestic Theater, New York City, NY

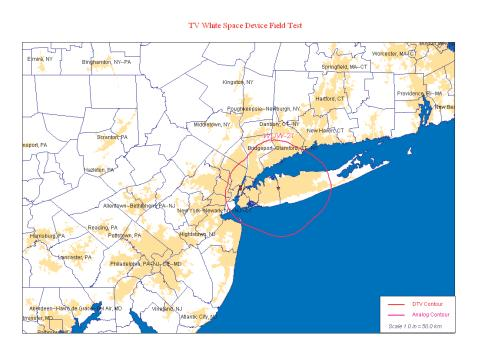


Figure G-28. Channel 21: WLIW

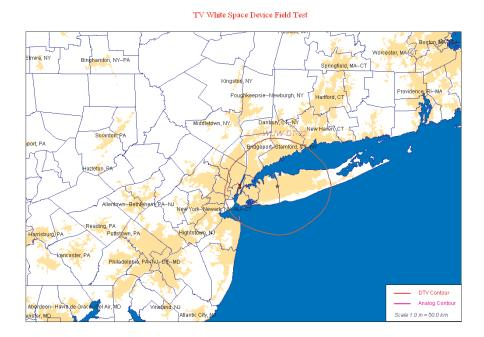


Figure G-29. Channel 22: WLIW-DT



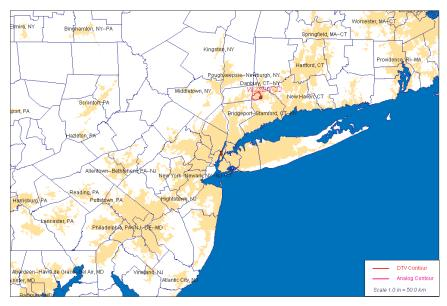


Figure G-30. Channel 22: W22BN

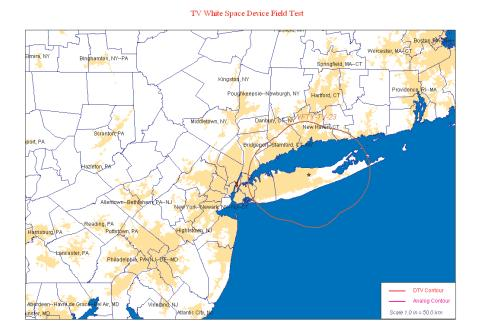


Figure G-31. Channel 23: WFTY-TV

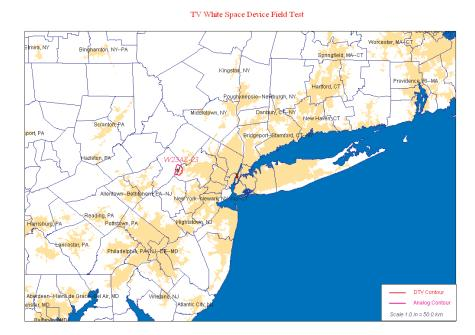


Figure G-32. Channel 23: W23AZ

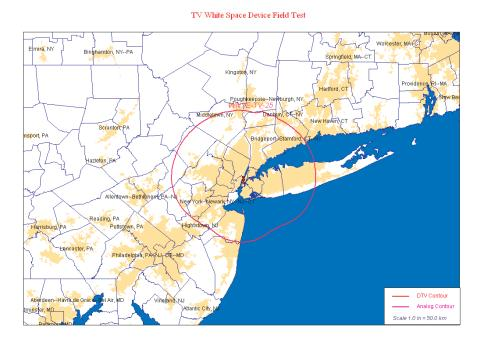


Figure G-33. Channel 25: WNYE-TV



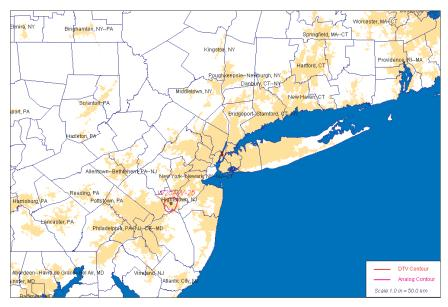


Figure G-34. Channel 25: W25AW

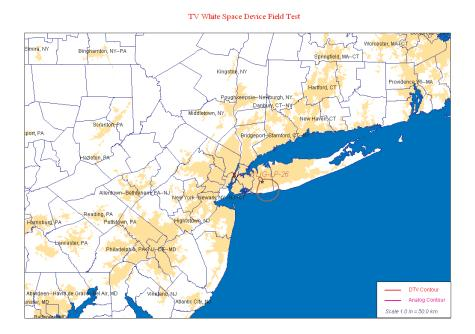


Figure G-35. Channel 26: WLIG-LP





Figure G-36. Channel 26: W26DB



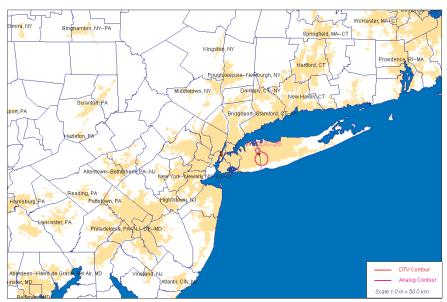


Figure G-37. Channel 26: W26DC

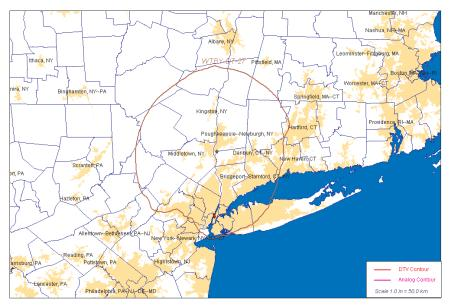


Figure G-38. Channel 27: WTBY-DT

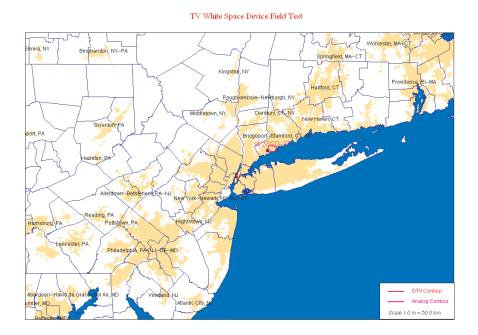


Figure G-39. Channel 27: W27CD

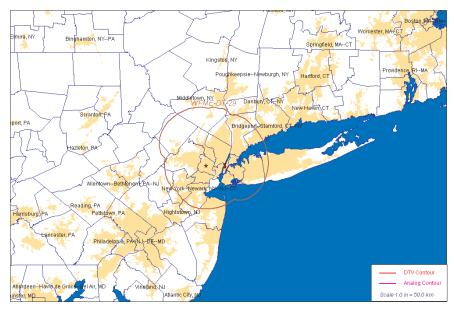


Figure G-40. Channel 29: WFME-DT

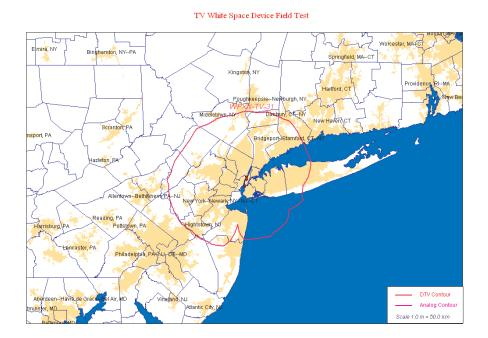


Figure G-41. Channel 31: WPXN-TV





Figure G-42. Channel 32: W32DC

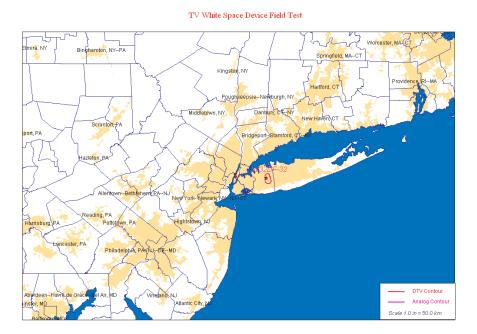


Figure G-43. Channel 32: W32DF





Figure G-44. Channel 34: W34DI

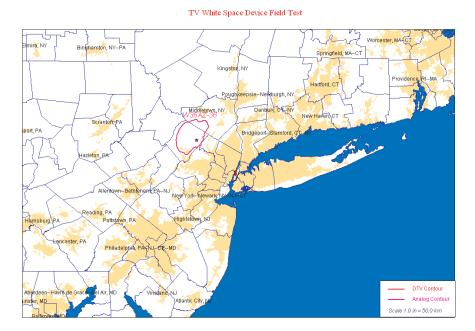


Figure G-45. Channel 36: W36AZ



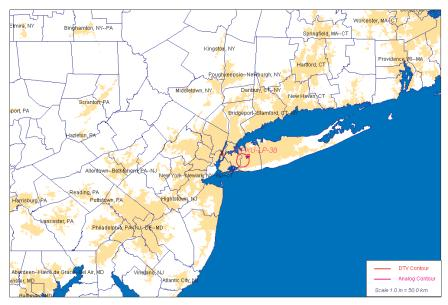


Figure G-46. Channel 38: WPXU-LP

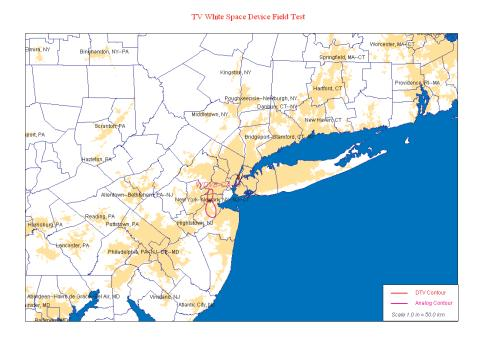


Figure G-47. Channel 39: WDVB-CA



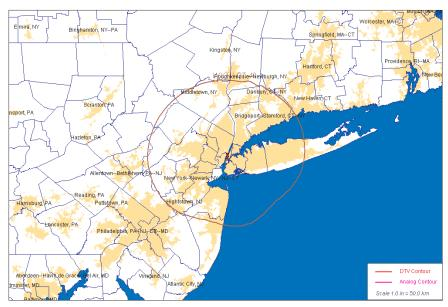


Figure G-48. Channel 40: WXTV-DT

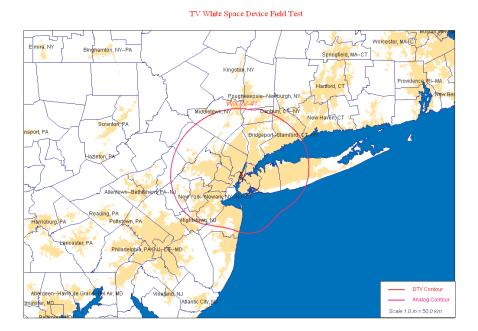


Figure G-49. Channel 41: WXTV

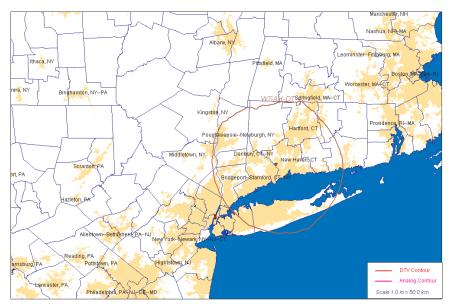


Figure G-50. Channel 42: WSAH-DT

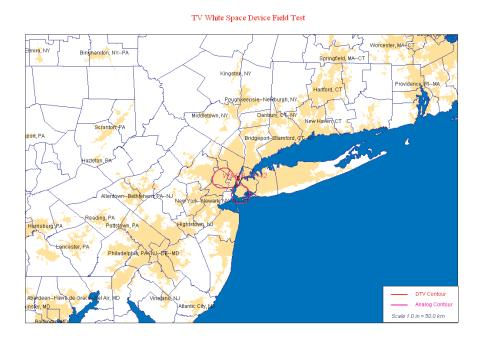


Figure G-51. Channel 42: WKOB-LP

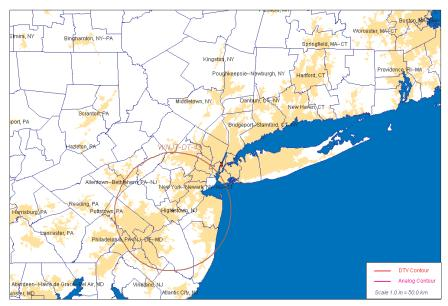


Figure G-52. Channel 43: WNJT-DT

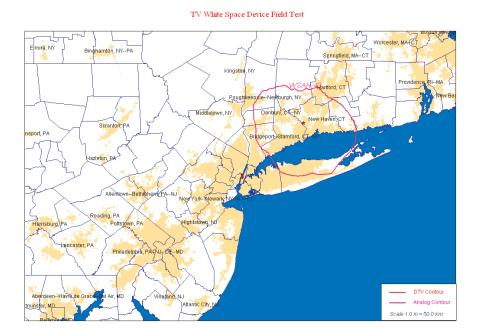


Figure G-53. Channel 43: WSAH

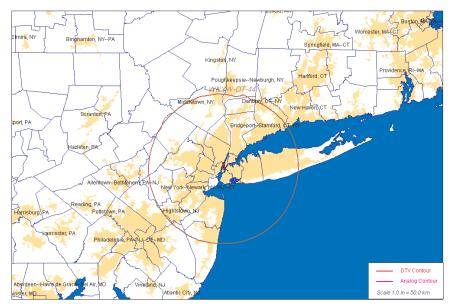


Figure G-54. Channel 44: WNYW-DT

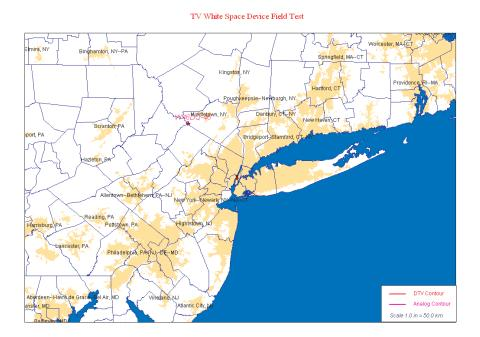


Figure G-55. Channel 46: W46DQ





Figure G-56. Channel 47: WNJU

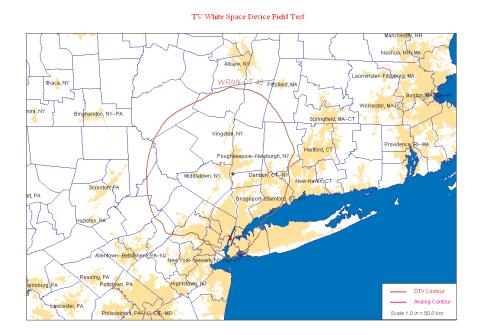


Figure G-57. Channel 48: WRNN-DT

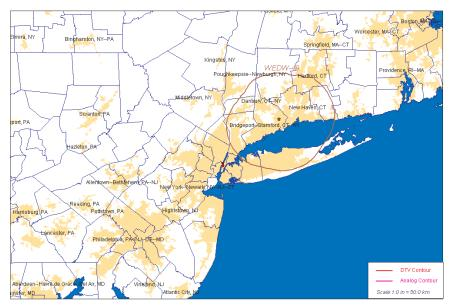


Figure G-58. Channel 49: WEDW

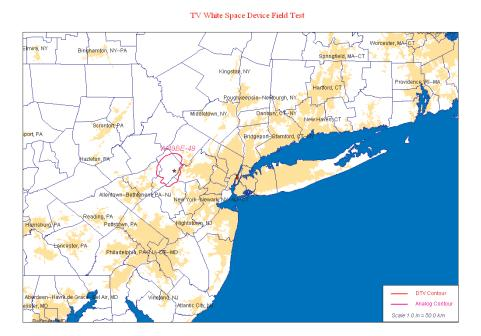


Figure G-59. Channel 49: W49BE



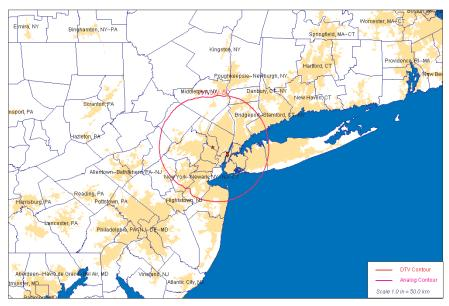


Figure G-60. Channel 50: WNJN

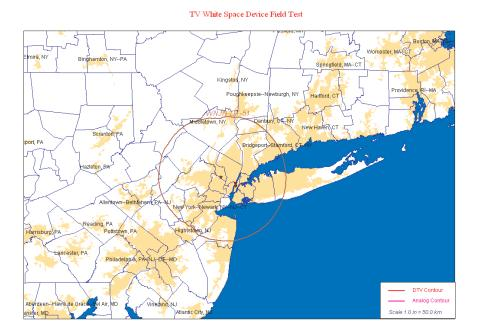


Figure G-61. Channel 51: WNJN-DT